## AGENDA SUPPLEMENT (1)

Meeting: Eastern Area Planning Committee

Place: Wessex Room, Devizes Corn Exchange, Market Place, Devizes

Date: Thursday 24 February 2022

Time: 3.00 pm

#### The Agenda for the above meeting was published on 16 February 2022. Additional documents are now available and are attached to this Agenda Supplement.

Please direct any enquiries on this Agenda to Stuart Figini, of Democratic Services, County Hall, Bythesea Road, Trowbridge, direct line 01225 718221 or email <u>stuart.figini@wiltshire.gov.uk</u>

Press enquiries to Communications on direct lines (01225)713114/713115.

This Agenda and all the documents referred to within it are available on the Council's website at <u>www.wiltshire.gov.uk</u>

#### 7 Planning Applications (Pages 3 - 36)

Slide presentation.

#### DATE OF PUBLICATION: 24 February 2022

This page is intentionally left blank



## Eastern Area Planning Committee

24<sup>th</sup> February 2022

#### 7a) 21/02477/OUT Land North of Quakers Road and South of Parkfields, Devizes

Residential development of up to 57 dwellings together with new vehicular accesses onto Parkfields and Quakers Road, parking, pedestrian links, areas of public open space and landscaping (Outline application relating to access)

Recommendation: Approve with conditions subject to completion of S106 agreement

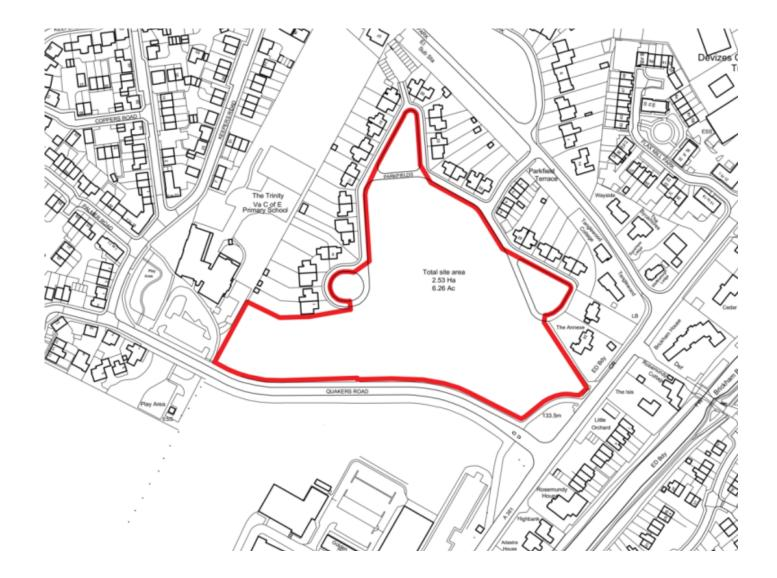




#### Site Location Plan

#### Aerial Photography

### **Location Plan**



### **Constraints Plan**



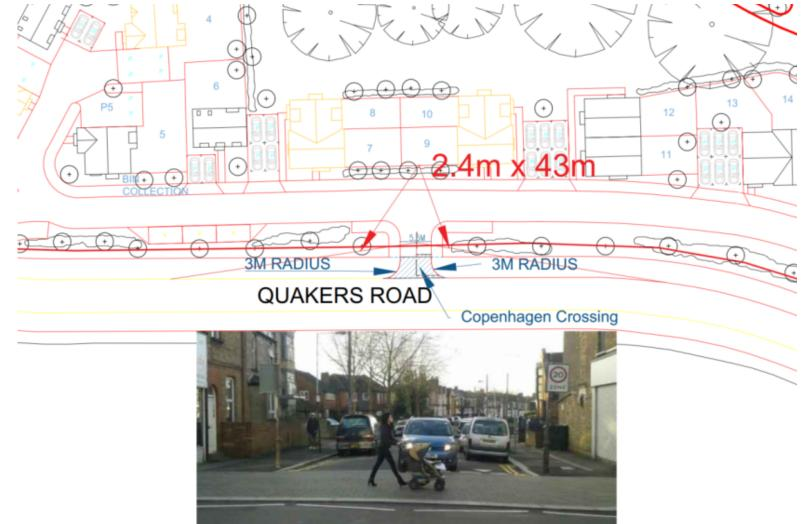
## **Indicative Layout Plan**



#### Accesses & Highways Improvements - Parkfields



### Access – Quakers Road



# 30 Total alle anna 2:50 Ma 0:25 Ac the state

Ŕ













311/

ST ST



#### Parkfield Terrace





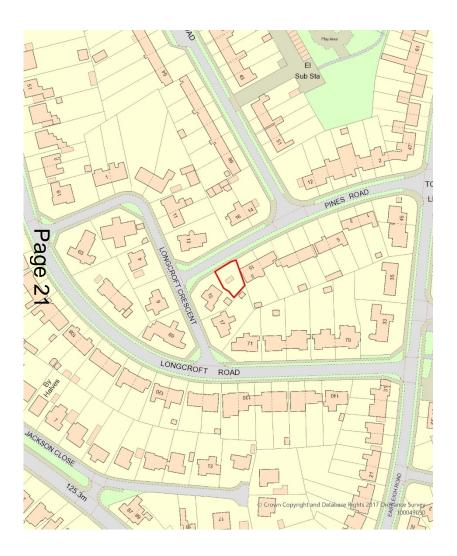




## **Indicative Layout Plan**



#### **7b)** PL/2021/09789 Land Adj 15 Pines Road (Known as 17 Pines Road), Devizes, Wilts, SN10 3AZ Detached dwelling (Resubmission of PL/2021/05314) Recommendation: Refuse





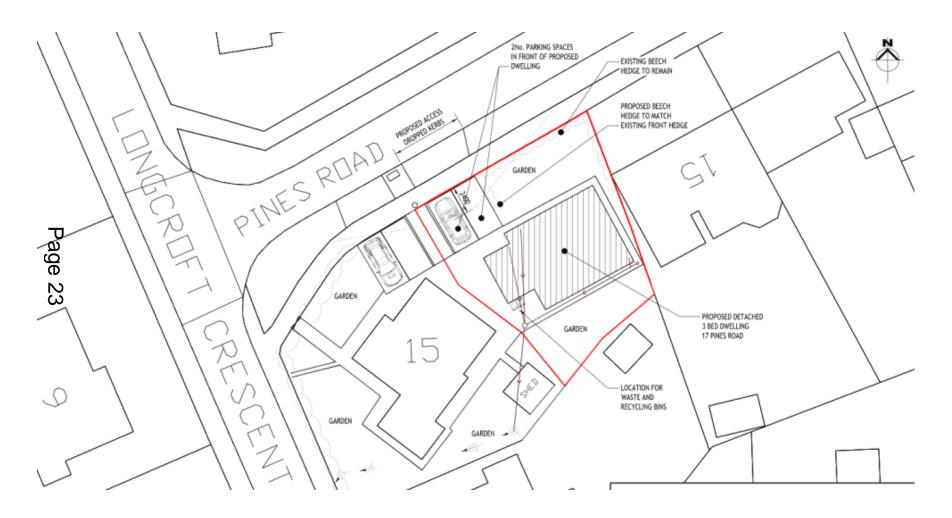
#### Site Location Plan

#### Aerial Photography

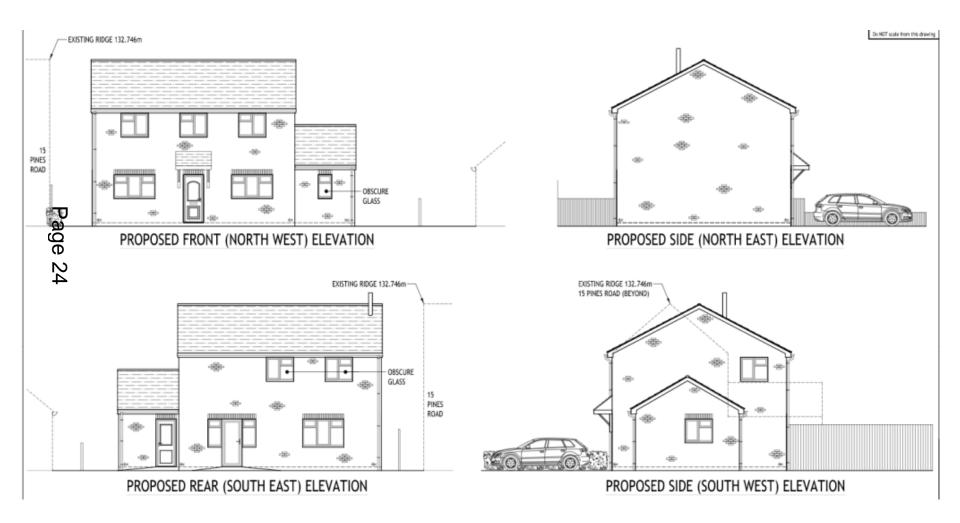
## **Location Plan**



## Site Plan



## **Proposed Elevations**



## **Proposed Floor Plans**



**Ground Floor** 

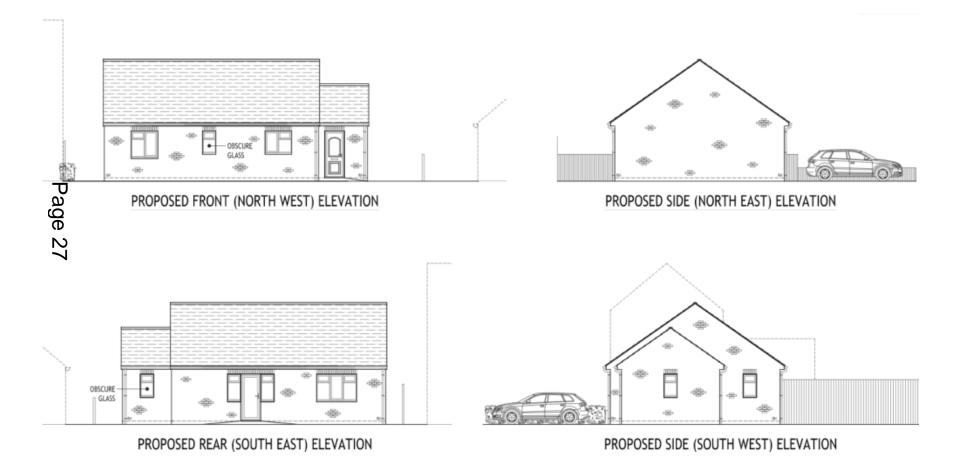
**First Floor** 

#### **Street Scene Plan**

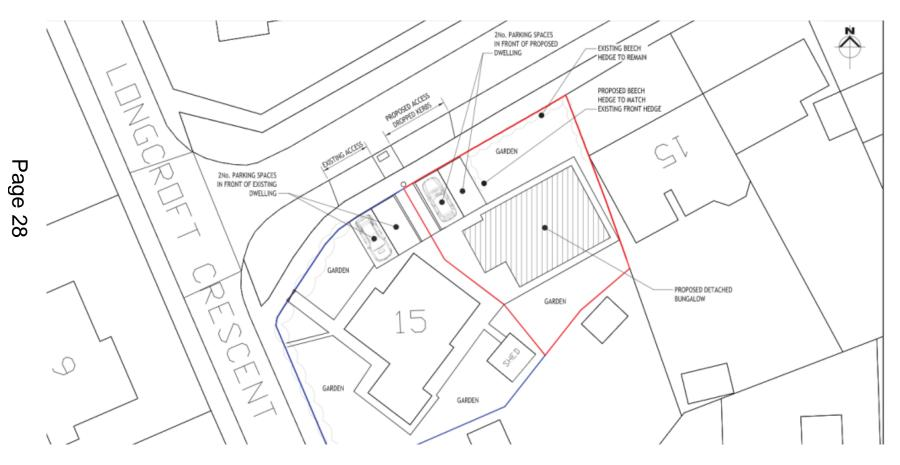


#### PROPOSED STREET SCENE ALONG PINES ROAD

### Approved Elevations for 21/02362/FUL



## Approved Site Plan for 21/02362/FUL



















## Eastern Area Planning Committee

24<sup>th</sup> February 2022